Golden Corner Commerce Park Fair Play, South Carolina Available for development and/or sale





Golden Corner Commerce Park

A manufacturing/warehouse/distribution park located within the Upstate South Carolina market.



Site Characteristics

- 322 acres; 268 buildable acres
- South Carolina "Certified Industrial Park" by SC dept. of Commerce

Location

- 2.1 miles to Interstate 85 via easy access to/from exit 2 or 4
- 111 miles to Atlanta, GA
- 143 miles to Charlotte, NC

Incentives

- Fee-in-lieu of tax (FILOT) eligible / Property Tax abatements
- Job Tax Credits & Job Development Credits
- Worker training assistance programs
- Foreign Trade Zone (FTZ) and Multi-County Industrial Park eligible

Due Diligence

- Phase 1 ESA (Complete, Clean)
- Wetlands Delineation (Complete, Approved Jurisdictional Determination)
- Endangered & Threatened Species Study (Complete, No issues found)
- Archeological Investigation (Complete, No issues found)
- Geotechnical Study Complete
 - Bearing Pressure: 4,000 PSF
 - Greater Bearing pressure Achievable with Engineered Solution

Power

- Served by Blue Ridge Electric Co-Op
- Dedicated 28 MVA substation on-site and operational

Water

- Served by Pioneer Rural Water District
- 1.0+ MGD water capacity

Sewer

- Served by Seneca Light & Water
- 2.5+ MGD waste water capacity

Fiber

- Dedicated bandwidth with speeds from 1GB to 100GB on protected circuits
- Access to 250+ mile backbone fiber optic network

Natural Gas

- Served by Fort Hill Natural Gas Authority
- 4 inch high pressure main, 350 psi

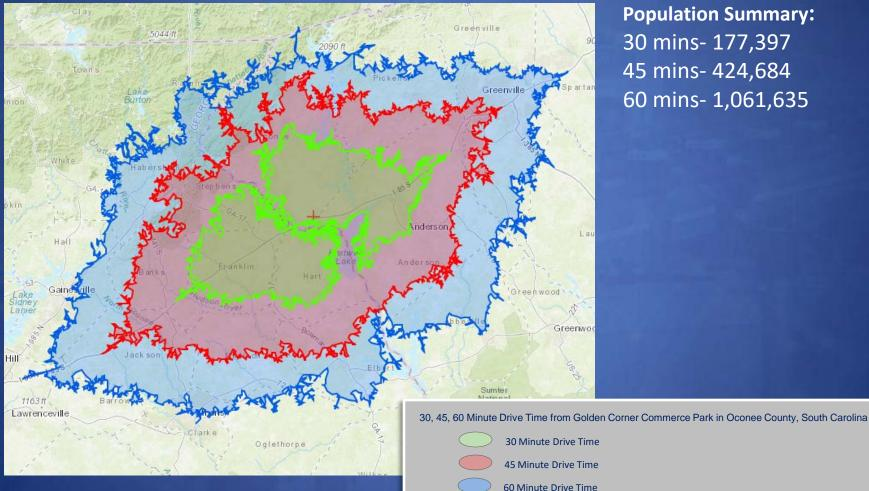
Proposed Master Plan



OCONEE COUNTY, SOUTH CARO PREPARED FOR: OCONEE ECONOMIC ALLIANCE

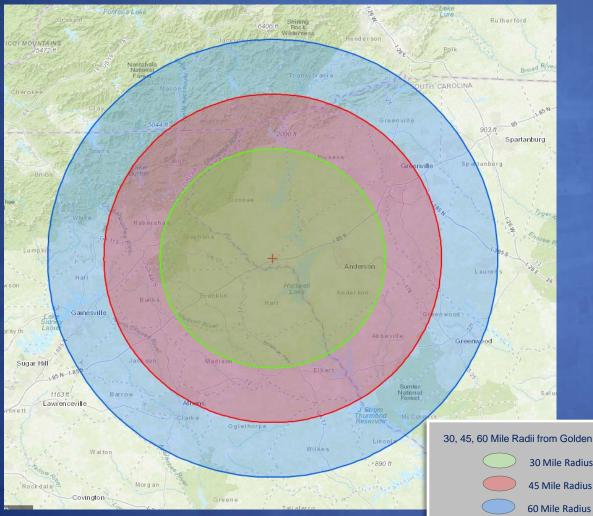
MAY 2016

30, 45 & 60 Minute Drive Time Report



Population Summary: 30 mins- 177,397 45 mins- 424,684 60 mins- 1,061,635

30, 45 & 60 Radii Report



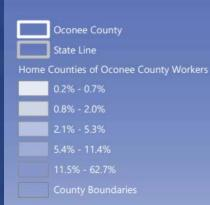
Population Summary: 30 miles- 433,459 45 miles- 1,063,620 60 miles- 2,071,488

30, 45, 60 Mile Radii from Golden Corner Commerce Park in Oconee County, South Carolina

30 Mile Radius

Oconee Labor Shed Map

Top 25 Home Counties of Oconee County Workers



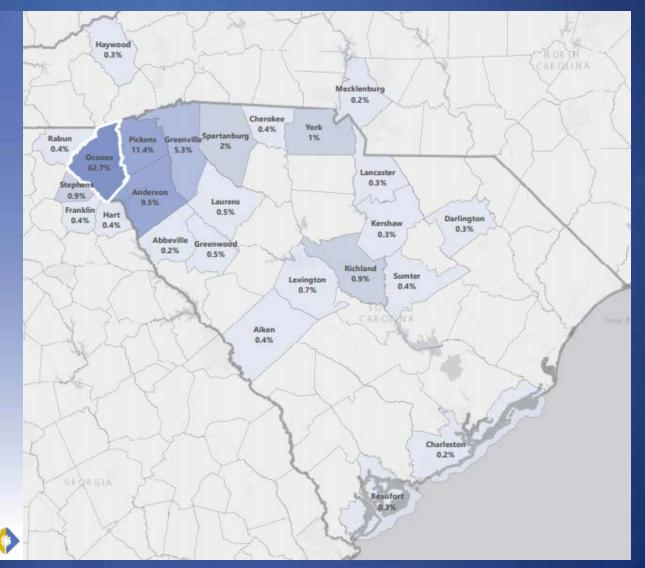
Source: Longitudinal Employer-Household Dynamics, US Census Bureau (2015 data)

This map is a product of the InfoMentum Suite of Services, developed by the SC Appalachian Council of Governments (SCACDG), Every macchable effort has been made to emate the accuracy of this information, however, the SCACOG, EDS Pathership, and the Occoree Economic Alliance expressly disclaim all liability with regard to use of this map.





A Decision Series Lower to House Series Content to House Series Content South Carolina





Distance to Automotive OEM's

