Seneca Rail Park

Seneca, South Carolina

Available for Development and/or Sale





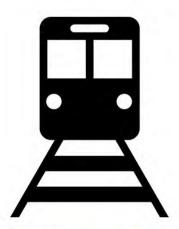


Seneca Rail Park

A rail served manufacturing and logistics park located within Upstate South Carolina



82 buildable acres



Rail served by Norfolk Southern



Positioned strategically between Atlanta, GA & Charlotte, NC



One hour from Greenville, SC

Site Characteristics

- 111 acres; 82 Buildable Acres
- South Carolina "Certified Industrial Park" by SC dept. of Commerce
- New Market Tax Credit eligible census tract
- Rail Served by Norfolk Southern

Location

- 2.4 miles to US 123/76 (divided 4-lane highway)
- 16 miles to I-85 with easy access to either exits 19 or exits 2 and 4 via Hwy 59
- 127 miles to Atlanta, GA
- 138 miles to Charlotte, NC

Incentives

- Fee-in-lieu of tax (FILOT) eligible / Property Tax abatements
- Job Tax Credits & Job Development Credits
- Worker training assistance programs
- Foreign Trade Zone (FTZ) and Multi-County Industrial Park (MCIP) eligible

Due Diligence

- Phase 1 ESA (Complete, Clean)
- Wetlands Delineation (Complete, Approved Jurisdictional Determination)
- Endangered & Threatened Species Study (Complete, No issues found)
- Archeological Investigation (Complete, No issues found)
- Geotechnical Study Complete
 - Bearing Pressure: 4,000 PSF
 - Greater Bearing pressure Achievable with Engineered Solution

Power

- Served by Blue Ridge Electric Co-op
- Dedicated future substation for site under construction

Water

- Served by Seneca Light and Water
- 1.0+ MGD water capacity

Sewer

- Served by Seneca Light and Water
- 2.5+ MGD available capacity

Fiber

- Dedicated bandwidth from 1GB to 100GB on protected circuits
- Access to 250+ mile backbone fiber optic network
- First site in the Upstate to be "Certified Fiber-Ready" by AT&T

Natural Gas

- Served by Fort Hill Natural Gas Authority
- 4 inch high pressure main, 350 psi

Proposed Master Plan for Park





SENECA RAIL PARK
OCONEE COUNTY, SOUTH CAROLINA

PREPARED FOR: OCONEE ECONOMIC ALLIANCE

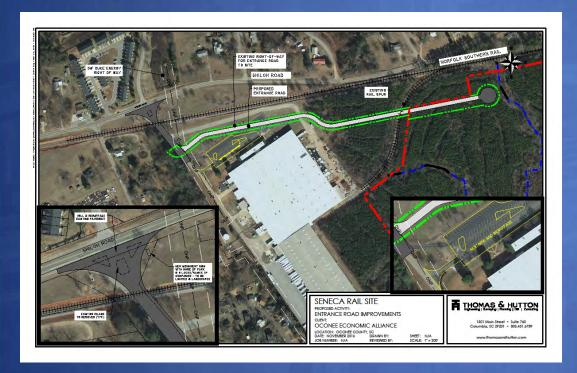
MAY 201





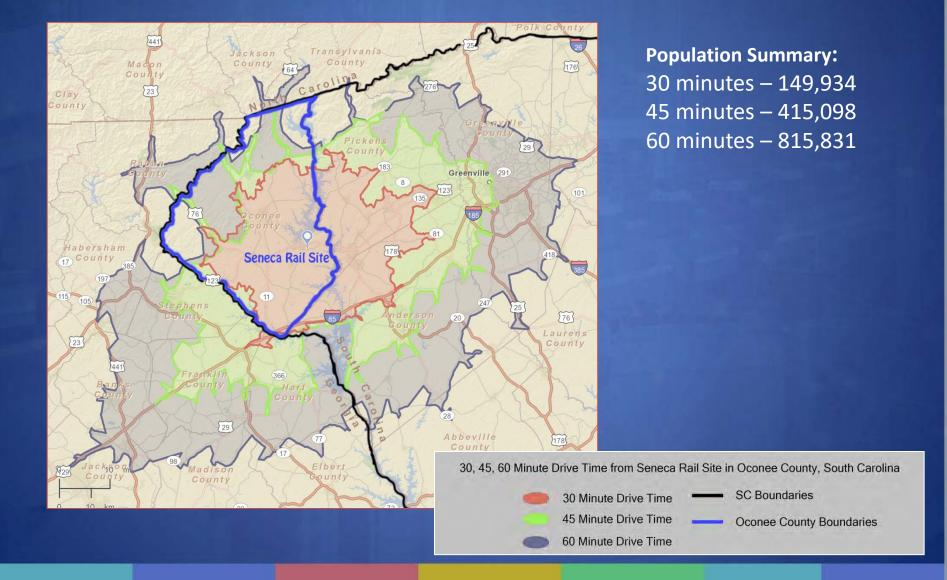


Improvements to Park to Begin Q1 of 2018

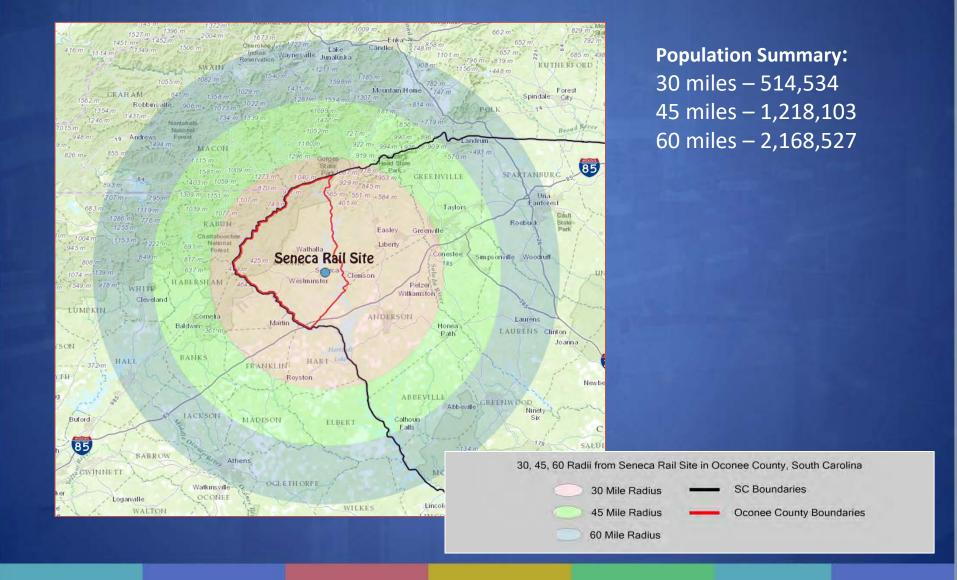


- Land Clearing of site begins in March to conclude in June
- New entrance road to be built/installed beginning in June and complete early Fall 2018

30, 45 & 60 Minute Drive Time Report



30, 45 & 60 Radii Report





Oconee Labor Shed Map

Top 25 Home Counties of Oconee County Workers

Oconee County

State Line

Home Counties of Oconee County Workers

0.2% - 0.7%

0.8% - 2.0%

2.1% - 5.3%

5.4% - 11.4%

11.5% - 62.7%

County Boundaries

Source: Longitudinal Employer-Household Dynamics, US Census Bureau (2015 data)

This map is a product of the info/Mentum Sum of Services, developed by the St. Appalsishian Casanill of Sovermann's SCACOS, Every nationable effort has been made to ensure the nationary of this information, however the SCACOS. Birds Pattinesting, and the Oceane Footnamic Alliance expressly disclorer all pathilly with research or use of the mass.

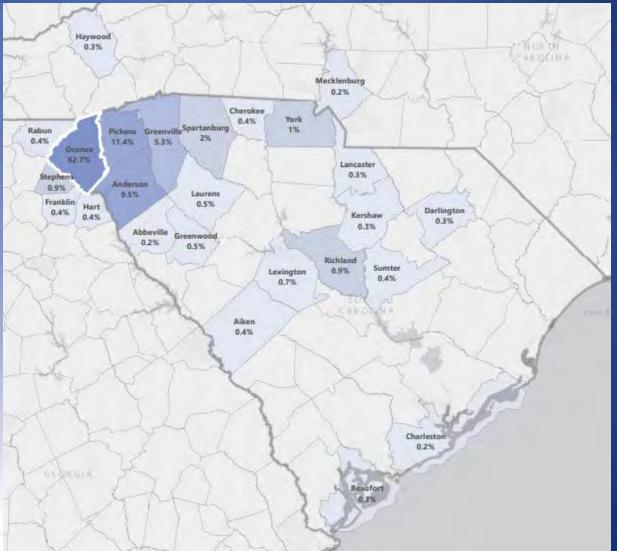
Å

0 25 50 Miles









Distance to Automotive OEM's

